

Sharing water: Multi-purpose of reservoirs and innovations

Partager l'eau : Multi-usages des réservoirs et innovations

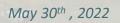




Ma Rivière et moi: a digital platform to enhance dialogue with river users and stakeholders

Benoît DESAINT, EDF Hydro







Sharing water: Multi-purpose of reservoirs and innovations Partager l'eau : Multi-usages des réservoirs et innovations




"Ma Rivière et moi" in a nutshell



"Ma Rivière et moi" is a free application which helps people to **perform** their activities (fishing, canoeing, hiking...) **safely** around EDF's hydro schemes by delivering real-time information on waterbodies' status.

Presentation summary

- EDF Hydro in few words
- Stakeholders' expectations
- Co-construction: from ideation to web and smartphone application
- Ma Rivière et moi features









Sharing water: Multi-purpose of reservoirs and innovations

Partager l'eau : Multi-usages des réservoirs et innovations



engagement for the benefit of the reservoirs' neighbours



EDF is the 1st hydro generator in Europe



427 hydropower plants operated in France



240 dams > 10 meters in France



More than 7 billions of m³ Stored in EDF reservoirs in France



Barrage de Bort-les-Orgues, crédit photo : DIDIER MARC / PWP

Sharing the use of water:

- ✓ Ensuring relevant water levels for tourism and safety (fire-fightin)
- Developing infrastructures for water activities (accesses, beaches, ...)
- ✓ Using water storage to the benefit of other activities : drinking water, manufacturing, biodiversity, artificial snow







Sharing water: Multi-purpose of reservoirs and innovations Partager l'eau : Multi-usages des réservoirs et innovations



Stakeholders expectations

Local representatives, anglers, sport clubs and other stakeholders are increasingly interested in specific, located and real-time information on the waterbodies' status in order to:

- Plan their activities
- know and mitigate risks
- Learn about the river and hydropower and interact with the operator of the facilities

Examples of the data required: reservoir levels, river flows, influenced river sections,...

















Sharing water: Multi-purpose of reservoirs and innovations

Partager l'eau : Multi-usages des réservoirs et innovations





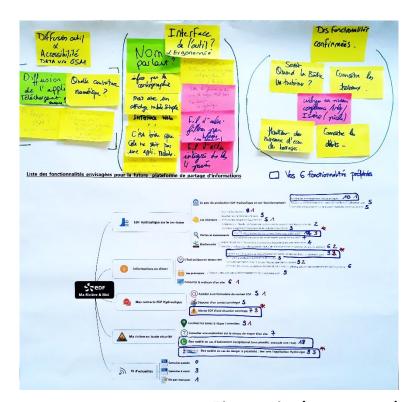
A tool designed with and for the stakeholders

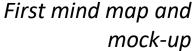


- Pilot rivers in the Pyrenees and the Alps to define the needs
- Workshops with stakeholders
- Decision to develop a single tool addressing the majority of expectations















Sharing water: Multi-purpose of reservoirs and innovations

Partager l'eau : Multi-usages des réservoirs et innovations





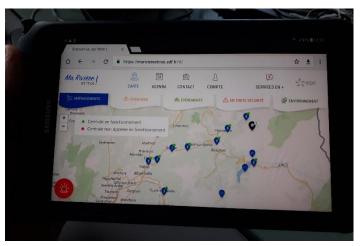
A tool designed with and for the stakeholders



- First interactive mock-up set up. Test with stakeholders
- Based on functional and ergonomic feedback, development of a prototype made available online from January 2019 with restricted access for users' testing















Sharing water: Multi-purpose of reservoirs and innovations

Partager l'eau : Multi-usages des réservoirs et innovations





A tool designed with and for the stakeholders



- First web version implemented online in July 2019 for the use of EDF summer safety officers along the rivers
- Perimeter extended to 105 facilities during summer 2020
- Mobile app released on Play Store and Apple Store in July 2020









Sharing water: Multi-purpose of reservoirs and innovations

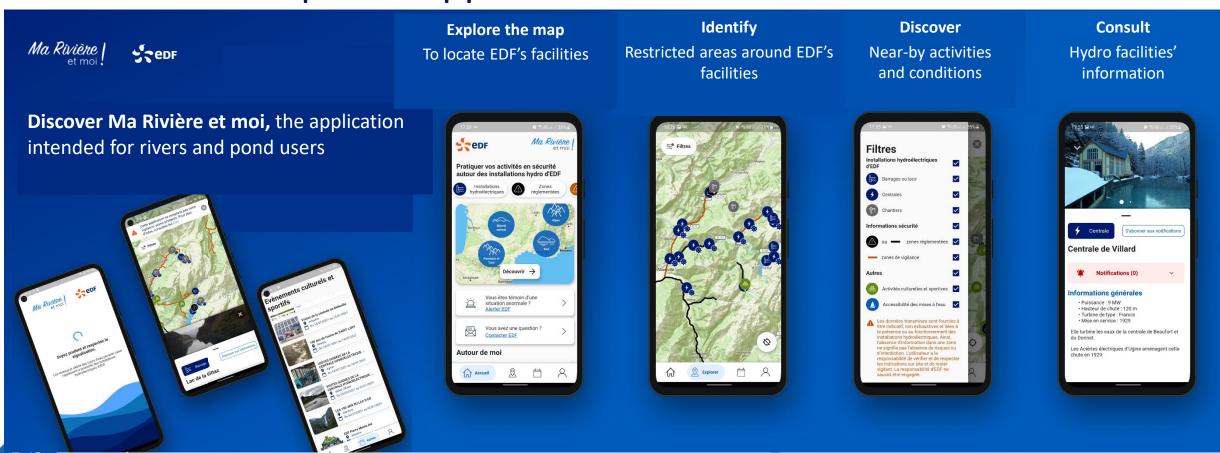
Partager l'eau : Multi-usages des réservoirs et innovations



Ma Rivière et moi features

More than 370 dams and hydro power plants now included

Focus on smartphone application services

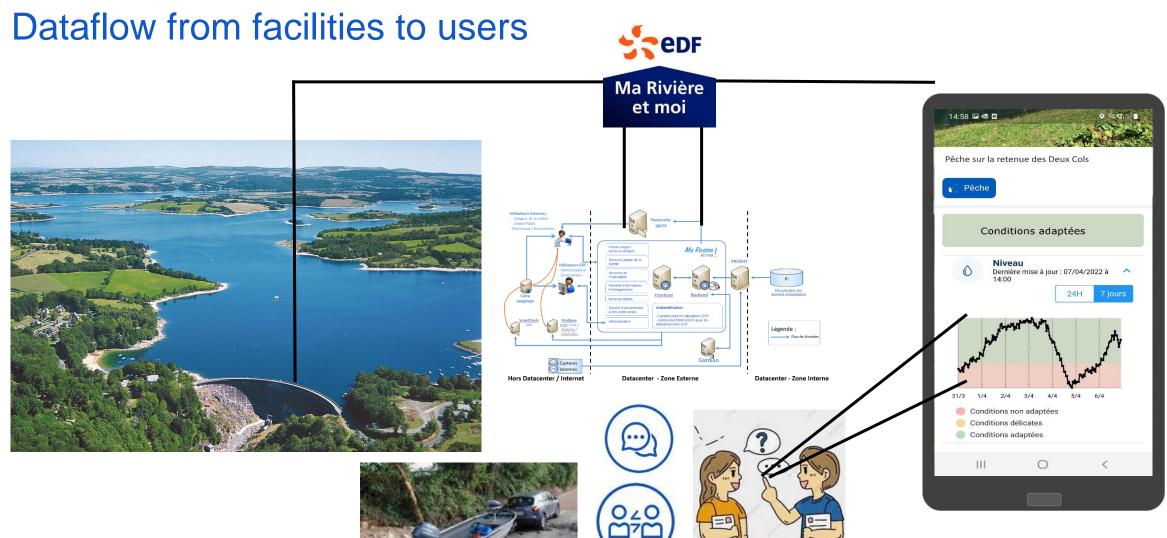




Sharing water: Multi-purpose of reservoirs and innovations

Partager l'eau : Multi-usages des réservoirs et innovations









Sharing water: Multi-purpose of reservoirs and innovations

Partager l'eau : Multi-usages des réservoirs et innovations



Conclusion



Ma Rivière et moi helps fostering the dams' acceptability by

- ✓ Easing the dialogue with stakeholders
- ✓ Developing the transparency of operation through real-time information provision
- ✓ Improving the safety conditions of tierce-parties' activities along the river
- ✓ Providing users' feed-back to the operator on river conditions and operation's impacts

